## Hawthorne

# Stop guide

B

#### Next services information

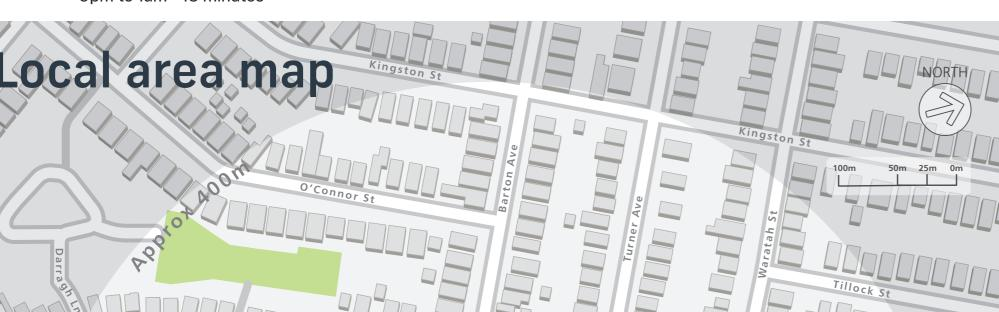
Visit transportnsw.info or scan this QR code for next services information



### **Transport connections**

L1 Dulwich Hill Line service frequency: Monday to Friday: 5am to 6am - 15 minutes 6am to 7am - 10 minutes 7am to 10am - 6 minutes 10am to 3pm - 10 minutes 3pm to 7pm - 6 minutes 7pm to 9pm - 15 minutes (10 minutes on Friday) 9pm to 1am - 15 minutes

Saturday, Sunday and Public Holidays: 5am to 9am - 15 minutes 9am to 7pm - 10 minutes 7pm to 9pm - 10 minutes (Saturday) 7pm to 9pm - 15 minutes (Sunday, Public Holidays) 9pm to 1am - 15 minutes



Bus services depart from:

For more details and of services

from other bus stops nearby,

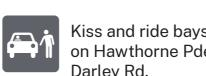
visit transportnsw.info

Bus stop 204032

towards Campsie

Bus stop 204042

towards Balmain

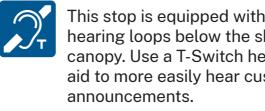


Kiss and ride bays are located on Hawthorne Pde and Darley Rd.

Bike parking spaces are located **A** in this area. For locations refer to the Local area map below.

## **Customer** assistance

Emergency Help Points link Emergency HELP directly to staff who can assist you. Penalties may apply for misuse of Emergency Help Points.



To report lost items visit

transportnsw.info or call 02

8584 5288. Monday to Friday

09:00 to 17:00 (excluding public

holidays). For hearing or speech

impairments, please contact the

National Relay Service on 133

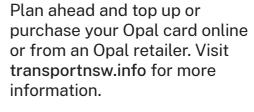
?

This stop is equipped with hearing loops below the shelter canopy. Use a T-Switch hearing aid to more easily hear customer



VISA

For light rail services, you can use an Opal card, a contactless credit or debit card or a linked device to pay for travel by tapping on and tapping off at the Opal readers on each platform.



Remember to both tap on and tap off to avoid a fine of up to \$550.00.

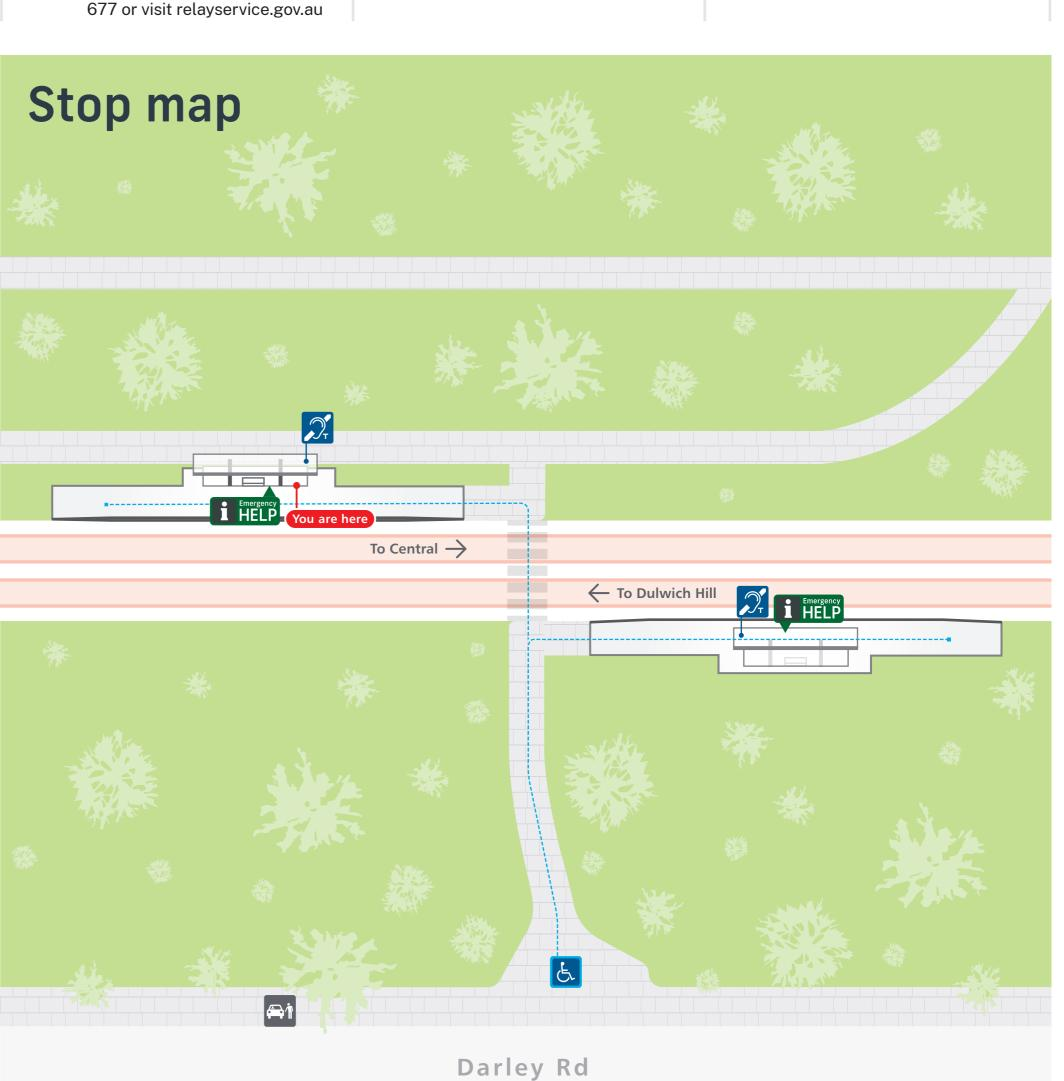
## Destinations



Hawthorne Canal Reserve

2 The Greenway

Tap on and tap off, every time.







#### Sydney light rail lines









#### Visit transportnsw.info

HAW\_APXP\_SAG\_WCAG