## Stop guide

**Next services information** 

Visit transportnsw.info or scan this QR code for next services information



#### Transport connections



L1 Dulwich Hill Line service frequency:

Monday to Friday: 5am to 6am - 15 minutes 6am to 7am - 10 minutes 7am to 10am - 6 minutes 10am to 3pm - 10 minutes 3pm to 7pm - 6 minutes 7pm to 9pm - 15 minutes (10 minutes on Friday)

9pm to 1am - 15 minutes

Saturday, Sunday and Public Holidays:

5am to 9am - 15 minutes 9am to 7pm - 10 minutes 7pm to 9pm - 10 minutes

7pm to 9pm - 15 minutes (Sunday, Public Holidays)

Bus services depart from: Bus stop 204\$550 towards Rodd Point, Abbotsford and Mortlake

Bus stop 204549 towards Central and Martin Place

For more details and of services from other bus stops nearby, visit transportnsw.info



A kiss and ride bay is located on Marion St.



Bike parking spaces are located in this area. For locations refer to the Local area map below.

### Customer assistance



Emergency Help Points link directly to staff who can assist you. Penalties may apply for misuse of Emergency Help Points.



This stop is equipped with announcements.




To report lost items visit transportnsw.info or call 02 677 or visit relayservice.gov.au

#### **Tickets**



For light rail services, you can use an Opal card, a contactless credit or debit card or a linked device to pay for travel by tapping on and tapping off at the Opal readers on each



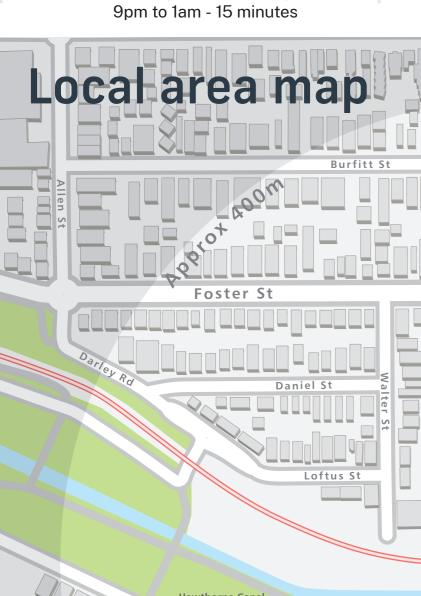
Tap on and tap off, every time. tap off to avoid a fine of up

#### **Destinations**



1 Lambert Park 2 The Greenway

(Saturday)

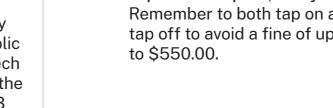




hearing loops below the shelter canopy. Use a T-Switch hearing aid to more easily hear customer

8584 5288. Monday to Friday 09:00 to 17:00 (excluding public holidays). For hearing or speech impairments, please contact the National Relay Service on 133

Remember to both tap on and to \$550.00.



information.

# Foster St 2 The Greenway

