Dulwich Hill

Stop guide

Next services information

Visit transportnsw.info or scan this QR code for next services information



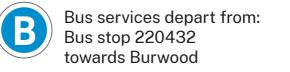
Transport connections

L1 Dulwich Hill Line service frequency: Monday to Friday: 5am to 6am - 15 minutes 6am to 7am - 10 minutes 7am to 10am - 6 minutes 10am to 3pm - 10 minutes 3pm to 7pm - 6 minutes 7pm to 9pm - 15 minutes (10 minutes on Friday) 9pm to 1am - 15 minutes

Saturday, Sunday and Public Holidays: 5am to 9am - 15 minutes 9am to 7pm - 10 minutes 7pm to 9pm - 10 minutes (Saturday) 7pm to 9pm - 15 minutes (Sunday, Public Holidays) 9pm to 1am - 15 minutes

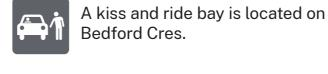
Southwest Link buses depart from: Bus stop 220488 towards Bankstown

> Bus stop 2204118 towards Sydenham.



Bus stop 220433 towards Petersham, Camperdown and Martin Place.

For more details and of services from other bus stops nearby visit transportnsw.info



St Marou

A

Bike parking spaces are located in this area. For locations refer

to the Local area map below.

NORTH

Help Points. This stop is equipped with hearing loops below the shelter Лт canopy. Use a T-Switch hearing

Emergency Help Points link

you. Penalties may apply

for misuse of Emergency

directly to staff who can assist

Emergency HELP

aid to more easily hear customer announcements. ? To report lost items visit transportnsw.info or call 02 8584 5288. Monday to Friday

Stop map

Tickets Customer assistance

VISA

For light rail services, you can use an Opal card, a contactless credit or debit card or a linked device to pay for travel by tapping on and tapping off at the Opal readers on each platform. Plan ahead and top up or

purchase your Opal card online or from an Opal retailer. Visit transportnsw.info for more information.

Tap on and tap off, every time. Remember to both tap on and tap off to avoid a fine of up to \$550.00.

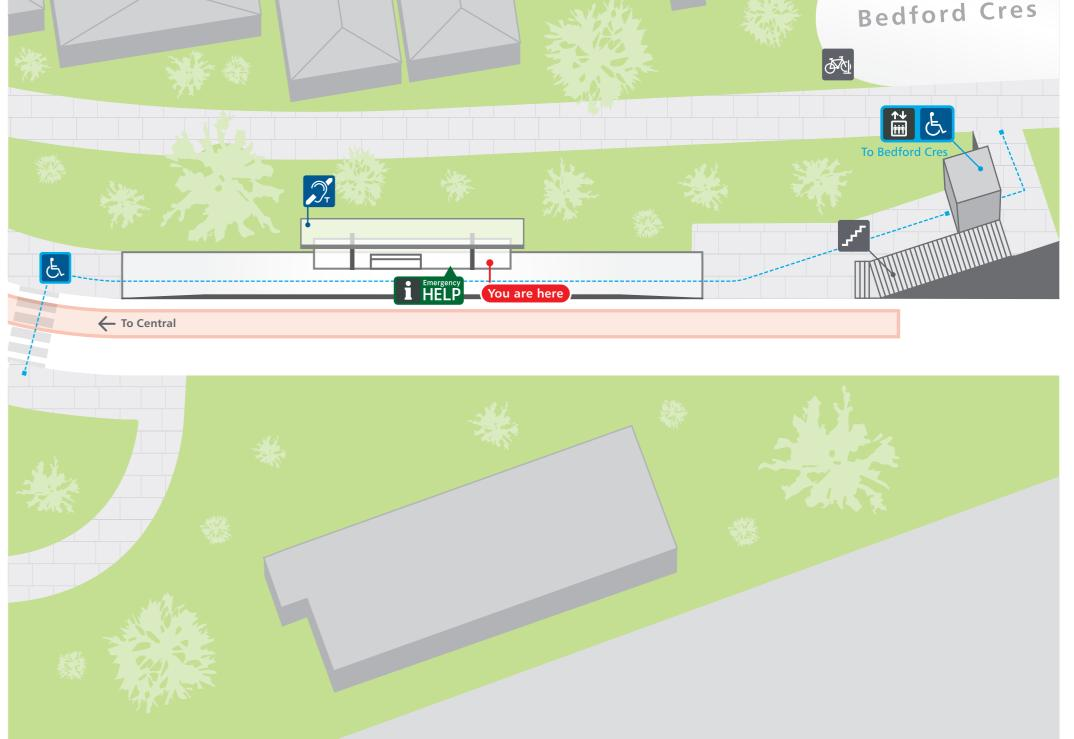
Destinations





















Visit transportnsw.info